a a star				Section 40
a			OF DEFENCE (AS)2 IAY 1987	(lor 2 PACES)
				ANNEX A TO
REPC	ORT OF AN UNIDENTIFIED FLYING OBJEC	T	ē	
A.	Date, Time & Duration of Sighting		182245A N 5 - 10 se	-
3.	Description of Object (No of objects, síze, shape, colour, brightness)		side, app)jects side by prox 10 ft wide and green no sound
e Ti se et g	Exact Position of Observer Location, indoor/outdoor, stationary/moving		Driving v object	vehicle towards
).	How Observed (naked eye, binoculars, other optical device, still or movie		Naked eye	
para ang ang ang ang ang ang ang ang ang ang	Direction in which object first seen (A landmark may be more useful than a badly estimated bearing)		SE to NW South FA (586210	MBRIDGE 1419)
	Angle of Sight (Estimated heights are unreliable)	innen af far an ann	approx 45	7%
} .	Distance (By reference to a known landmark		25 to 30 observer	yards from
	Movements (Changes in E, F & G may be of more use than estimates of course and speed)		NIL	анный баланныйны баларындары ««Кайн банжандар бай байнаны байнаны байнаны байнаны байн
J.	Met Conditions during Observations	5	Clear vis	ibility & high

Nearby Objects (Telephone lines, high voltage lines, reservoir, lake or dam, swamp or marsh, river, high buildings, tall chimneys, steeples, spires, TV or radio masts, airfields, generating plant, factories, pits or other sites with floodlights or night lighting)

К.

Sodium Street lights Near river and mooring area

© Crown Copyright

.4.

L.	To whom reported (Police, military, press etc)	Police
15		
M.	Name & Address of Informant	Section 40
N.	Background of Informant that may be volunteered	Stores Manager at Southend airport
٥.	Other Witnesses	Nil
Ρ.	Date, Time of Receipt	190630Z May 87
Q.	Any Unusual Meteorological Conditions	No.
R.	Remarks	Southend ATC contacted by Police and stated that an aircraft departed in the direction of the sighting at 182249A May
<u></u>		87 Section 40

Date. 19 May 87...

Distribution:

Sqn Ldr Duty Ops Officer AF Ops

Sec(AS)2 AEW/GE DI 55 File AF Ops/2/5/1

	and the second	and the second se	ers.
			14 14 14 14 14 14 14 14 14 14 14 14 14 1
		(<u>E</u> 34)	A STREET
taine -		Section 40	12
<u>.</u>		WINISTRY OF DEFENS	14 A.
		Sec.(AS)2 19 MAY 1987	
		TILLS 12/2	132
с. 1	CAB137 19/2036 138C4106		100 - 100 - 100 - 100 - 100 - 100 - 100 - 100 - 100 - 100 - 100 - 100 - 100 - 100 - 100 - 100 - 100 - 100 - 100
а ^и и	For Car		
	ROUTINE 19201JZ MAY 07		R _{inte}
í.	FROM RAF WEST DRAYTON TO MODUK AIR		The state of the s
S. S			
1	SIC ZAF SUBJECT: AERIAL PHENOMENA		Super Strates
		ITH SHALLER METAL	
	ATTACHMENTS, SILVER C. SALFORD, OUTDOORS, STATIO	NARY D. NAKED	A. A.
1	GYE E. FART F. 90 DEGREES G. 2 TO 3 MILES M. BILL	ADY J. CAUDK K. HOHE	
1	Section 40		Sec. 1
	N. NOME O. WIFE P. 161940Z MAY 97 DT		يە ب بار
- 8			
			14

	DISTRI	BUT 1	ion zaf		· · · · ·		
						<u>1</u>	22
u.	Cab	鸭	Sec (A8)	ACTION (CXJ 1	合产设合	Start of
	CAN	-	ACB(P)	и и и и и и			
	cyd		DD GE/AEN	а 2 а. ² – л. л.	так к Как к		
	Cev	1	DI 65		د بر به در		2
	Cal V	1	D BTI				
	. i						



With The Compliments of O i/c AF Ops SEC (AS)2 19 MARCON AIR FORCE OFERATIONS NARS 2 5 Rection 40 Ministry of Defence Main Building Whitehall Landen London SW1A 2HB

MINISTRY US DATENCE Section 40

REFORM MATTICE ONTICE MANUAL OF ATT TRAVE CONTICE Fort 1 20.12.76 Amondment 12. Date, Time Duration of Sighting. $15/5/$7 Joint Control Control Date, Time Duration of Sighting. 15/5/$7 Oloo. Date, Time Duration of Sighting. 15/5/$7 Oloo. Date Tosition of Object Section 40 TOHNSHILL LUCHWINNER, U. Bisect Position of Object Direction in which Object was first scen. EASTARLY. Augular Direction of Object 90° A B.VK HURICON Distance of Object from Observer. A LUNG WAY OFF. Now Colspan="2">Now C Now Colspan="2">Now Colspan="2">Now Colspan="2">Now Colspan="2">Colspan="2"Colspan="2"Colspan="2"Colspan="2"Colspan="2"Colspan="2"Colspan$		The National Archives' referenc	e DEFE 24/1926/1	
MANUAL OF ATR TRAPPLE SERVICE Fort 1 20.12.76 Amendment 12. Date, Time Duration of Sighting. $I \leq 5/5/37$ 0/00. Description of Object 2. INTERMITTENT FLASHING LICHTS. Exact Position of Observer. Sector 40 ToHNSHILL LOCHWINNOL4. How Observed. NAMEO FYF. Direction in which Object was first scen. EASTARLY. Angular Elevation of Object 90° ABNYK HURIZON. Distance of Object from Observer. A LUNG WAY OFF. Novements of Object. Nove 6. To When Reported. Sector 40 District Move 6.				(=79)
20,12.76 Amondment 12. Date, Time Duration of Sighting. $I \le / 5/87 \qquad O100.$ Description of Object 2 INTERMITIENT FLASHING LIGHT. Exact Position of Observer. Section 40 To HNS HILL Lockwinnect. NAMED EYE. Direction in which Object was first seen. EAMERLY. Angular Elevation of Object 90° JABAVE HURIZON Distance of Object from Observer. A LONG WAY OFF. Novements of Object. Nove, Long Long the etc. Nove. Nove. To When Reported. Section 40 D WATCH AT-ANTIC Hust.				cion 40
Date, Time Duration of Sighting. 15/5/87 0100 Description of Object 2 INTERMITTERS FLASHING LIGHTS Exact Position of Observer. Section 40 To HNS HILL LochWINNUL 4. How Observed. NAMED EYE. Direction in which Object was first seen. EASTBELY, Angular Blewntion of Object 96° ABOVE HURIZON Distance of Object from Observer. A LONG WAY OFF. Novements of Object. Noving Clouds, Haze, nist etc. Name. Noving Clouds, Haze, nist etc. Name. To When Reported. To When Reported. D WATCH ATANGE HuutE.	<u>P</u>		PPPONAPHAR TALE TALE	
$\frac{15 \left 5 \right 87}{2} 0100.$ Description of Object $\frac{2}{2} INTERMITTERT FLASHING LIGHTS.$ Exact Position of Observer. $\frac{8000000}{500000000000000000000000000000$		20.12. 10 Amendment 12.		and an and set of the s
Description of Object 2 INTERMITTERT FLASHING LIGHTS, Exact resition of Observer. Section 40 To HNS HILL LOCHWINNOL & How Observed. NAMED FYE. Direction in which Object was first seen. FASTERLY, Angular Elevation of Object 90° ABOVE HURIZON Distance of Object from Observer. A LONG WAY OFF. Novements of Object. Hateerological Conditions During Observations. Hoving Clouds, Haze, mist etc. NONE. NONE. To When Reported. Section 40 D WATCH A TUNNIC Huust,	Date, Time Duration of S	ighting.	· · · ·	
Description of Object 2 INTERMITTERT FLASHING LIGHTS, Exact resition of Observer. Section 40 To HNS HILL LOCHWINNOL & How Observed. NAMED FYE. Direction in which Object was first seen. FASTERLY, Angular Elevation of Object 90° ABOVE HURIZON Distance of Object from Observer. A LONG WAY OFF. Novements of Object. Hateerological Conditions During Observations. Hoving Clouds, Haze, mist etc. NONE. NONE. To When Reported. Section 40 D WATCH A TUNNIC Huust,	intelen	raa		1 4 10 10 1
 2 ΙΝΤΕRΜΠΤΕΡΑΛ ΓΕΑΒΗΙΝΟ LIGHT. Exact Position of Observor. Section 40 To HNISHILL Locid WINNOL 41. How Observed. NAMEO EYE. Direction in which Object was first seen. EASTERLY. Angular Elevation of Object Go A BUVE HURIZON Distance of Object from Observor. A LUNG WAY OFF. Hovements of Object. Noving Clouds, Hare, mist etc. CLEAN. Hearby Objects. NOWE. To Whon Reported. Section 40 D' WATCH ATANTIC HURIE. 	15/5/0/0000		· · · · ·	
 2. INTERMITTER FLASHING LIGHT. Exact Position of Observer. Section 40 To HNS HILL Loch WINNOL 4. How Observed. NAMEO EYE. Direction in which Object was first seen. EASTERLY. Angular Elevation of Object Go^o A BIVE HURIZON. Distance of Object from Observer. A LUNG WAY OFF. Novements of Object. Novements of Object. Nove. Hearby Objects. NOWE. To Whom Reported. Section 40 D' WATCH Alantic House. 	Decemintion of Object			
Exact Position of Observor. Section 40 To HNSHILL LuchWINNULH. How Observed. NAWEO EYE. Direction in which Object was first seen. EASTERLY. Angular Elevation of Object Go ABOVE HUPIZON Distance of Object from Observor. A LUNG WAY OFF. Novements of Object. Novements of Object. Heteorological Conditions During Observations. Howing Clouds, Haze, mist etc. CLEAP. Nearby Objects. NONE. To Whon Reported. Section 40 D WMCH ATCHNTIC House.		sec to Acusare Licare		
Section 40 JOHN SHILL Locif WINNUL #J. How Observed. NAMEO EYE. Direction in which Object was first seen. EASTERLY. Angular Elevation of Object 90° ABOVE HUDIZON- Distance of Object from Observer. A LUNG Way OFF. Novements of Object. Hearby Objects. NUME. To Whom Reported. Section 40 D' WAY OFF.	2 INTERMIT	wi persinte civiti		
How Observed. NAMED FYE. Direction in which Object was first seen. EASTERLY. Angular Elevation of Object 90° ABUVE HURIZON Distance of Object from Observer. A LUNG WAY OFF. Novements of Object. Novements of Object. Novements of Object. Nearby Objects. NowE. To When Reported. D' WATCH AlcANTIC HOUSE.	Exact Position of Observ	ver.		
How Observed. NAMED EYE. Direction in which Object was first seen. EASTERLY. Angular Elevation of Object 90° ABOVE HUDIZON Distance of Object from Observer. A LONG WAY OFF. Novements of Object. Hereroological Conditions During Observations. Noving Clouds, Haze, mict etc. NUME. NUME. To When Reported. Socion 40 D' WATCH AlconTic House.	Section 40	JOHNSHILL L	OCHWINNOCH.	
NAMED EYE. Direction in which Object was first seen. EASTERLY. Angular Elevation of Object 90° ABIVE HUDIZON Distance of Object from Observor. A LUNC WAY OFF. Novements of Object. Hovements of Object. Hovenents of Object. Hearby Objects. NUNE. To Whom Reported. Section 40 D WATCH ATLANTIC HOUSE.				
Direction in which Object was first seen. EASTARLY. Angular Elevation of Object 90° ABOVE HURIZON. Distance of Object from Observor. A LUNG WAY OFF. Novements of Object. Novements of Object. Heatorological Conditions During Observations. Hoving Clouds, Haze, mist etc. LEAAN. Hearby Objects. NUME. To Whom Reported. Section 40 D WATCH ATUANTIC House.	How Observed.		,	
EASTERLY. Angular Blevation of Object 90° ABOVE Hopizon. Distance of Object from Observer. A LONG WAY OFF. Novements of Object. Novements of Object.	NAUED EY	E.	- - - - -	
EASTERLY. Angular Blevation of Object 90° ABOVE Hopizon. Distance of Object from Observer. A LONG WAY OFF. Novements of Object. Novements of Object.	Direction in which Obje	nt was first seen.		
Angular Elevation of Object 90° ABové Hurizon Distance of Object from Observer. A LONG WAY OFF. Novements of Object. Neterorological Conditions During Observations. Hoving Clouds, Haze, mist etc. C LEAR. Nearby Objects. To Whom Reported. Section 40 D' WATCH A'L-ANTIC House.	····			
90° ABOVE HORIZON Distance of Object from Observer. A LONG WAY OFF. Novements of Object. Novements of Object. Noving Clouds, Haze, mist etc. Nowing Clouds, Haze, mist etc. NowE. NowE. To Whom Reported. Section 40 D WATCH Al-ANTIC House.	EASTERLY			
90° ABOVE HORIZON Distance of Object from Observer. A LONG WAY OFF. Novements of Object. Novements of Object. Noving Clouds, Haze, mist etc. Nowing Clouds, Haze, mist etc. NowE. NowE. To Whom Reported. Section 40 D WATCH Al-ANTIC House.	Angular Elevation of Ob	jeet		
Distance of Object from Observer. A LUNG WAY OFF. Movements of Object. Movements of Object. Moving Clouds, Haze, mist etc. Nearby Objects. NUNE. NUNE. To Whon Reported. Section 40 D WATCH A T-ANTIC House.				
A LUNG WAY OFF. Novements of Object. Heteorological Conditions During Observations. Moving Chouds, Haze, mist etc. $C \perp FAR$. Nearby Objects. NONE. To Whom Reported. Section 40 D' WATCH Al-ANTIC HOUSE.				
Novements of Object. Neteorological Conditions During Observations. Moving Clouds, Haze, mist etc. Nearby Objects. NONE. To Mhom Reported. Section 40 D' WATCH ATHANTIC House.			•	· · · ·
Heteorological Conditions During Observations. Noving Clouds, Haze, mist etc. Nearby Objects. NowE. To Whom Reported. Section 40 D' WATCH ATCANTIC HousE.	ALUNG	WAY OFF.		
Heteorological Conditions During Observations. Noving Clouds, Haze, mist etc. Nearby Objects. NowE. To Whom Reported. Section 40 D' WATCH ATCANTIC HousE.			an di ta magin maning na ngang ngana mining in di nganahang manan nanang manan di salam di nang mining mining m	
Noving Clouds, Haze, mist etc. Nearby Objects. NUNE. To Whom Reported. D' WATCH Al-ANTIC HousE.	Movements of Ubject.		·	
Noving Clouds, Haze, mist etc. Nearby Objects. NUNE. To Whom Reported. D' WATCH Al-ANTIC HousE.		· · · ·		
Noving Clouds, Haze, mist etc. Nearby Objects. NUNE. To Whom Reported. D' WATCH Al-ANTIC HousE.	Deteorological Conditio	ns During Observations.	nite and a subject of the second s	
To Whom Reported. D' WAICH AILANTIC HOUSE.	Moving Clouds, Haze, mi	at at a	· ·	
To Whom Reported. D' WAICH AILANTIC HOUSE.				n a Marine an
To Whom Reported. D' WAICH AILANTIC HOUSE.	Nearby Objects.			
D'WAICH ATLANTIC HOUSE.		VONE.	ан на ²⁶ ан А	
D'WAICH ATLANTIC HOUSE.				a an
ATLANTIC HOUSE.	To Whom Reported.			• .
		DWATCH	lation of the later of the late	
			70 6 3 1- 1	a an a farair an Analain a Guidean an An Ghillinn, ann an Suigh far Albannan an An

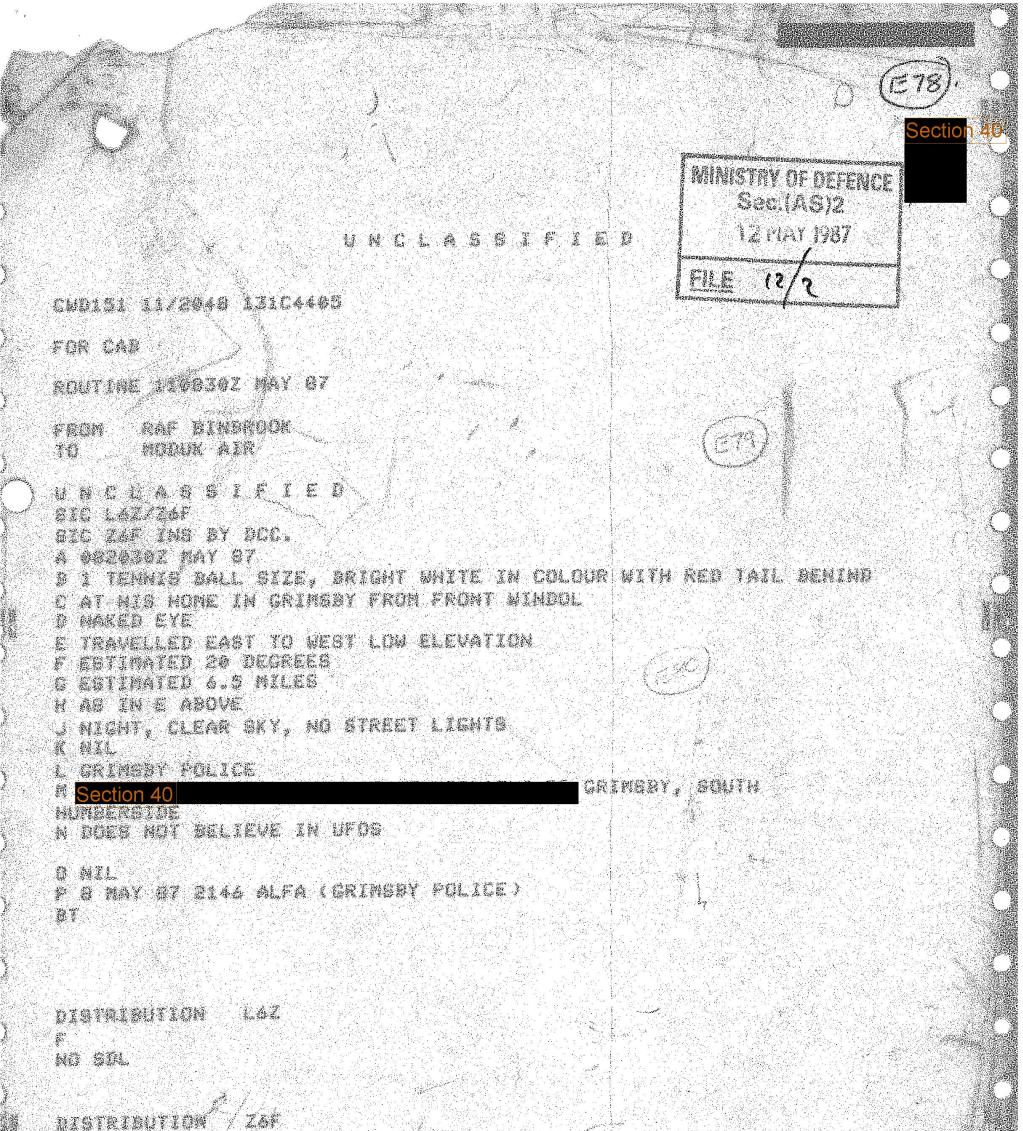
Any Background Information on the Informant that may be Volunteered.


Other Witnesses.

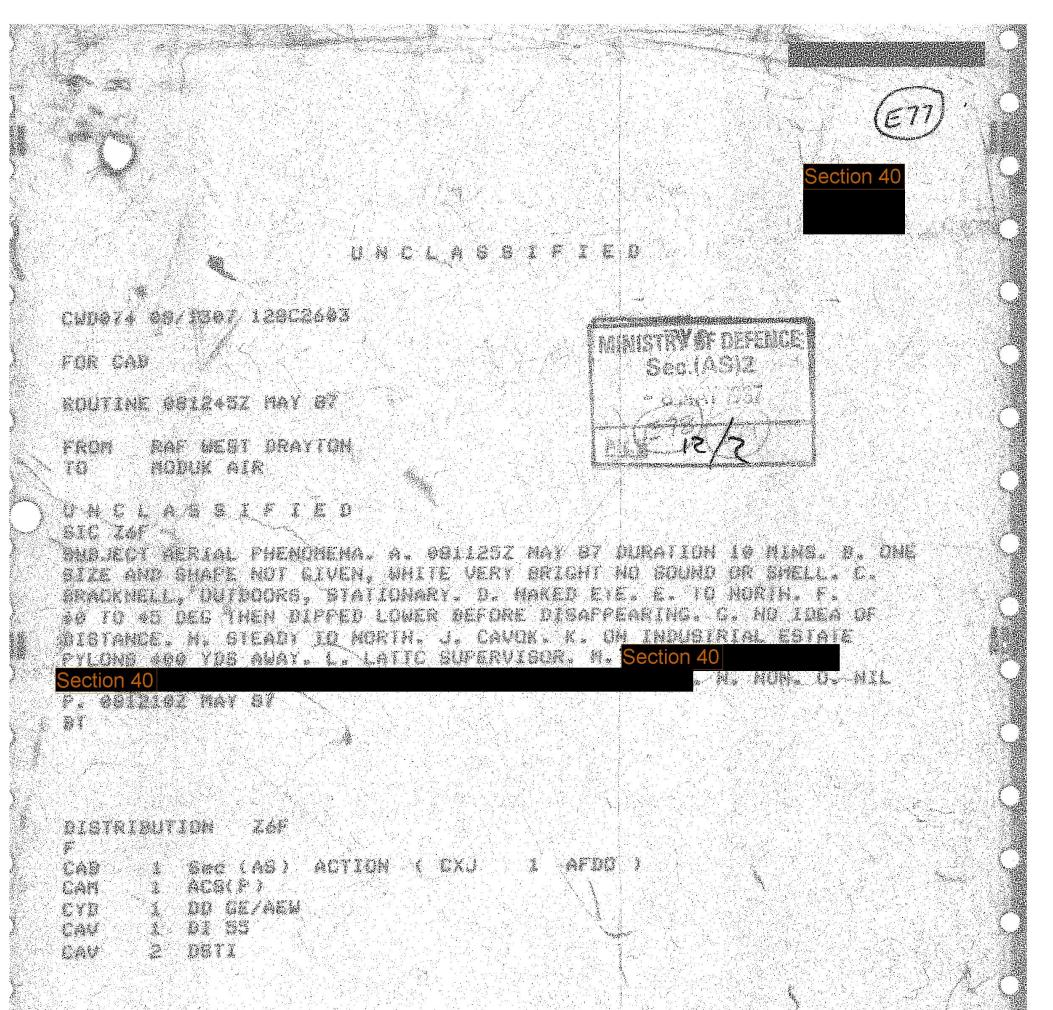
1.


WIFE.

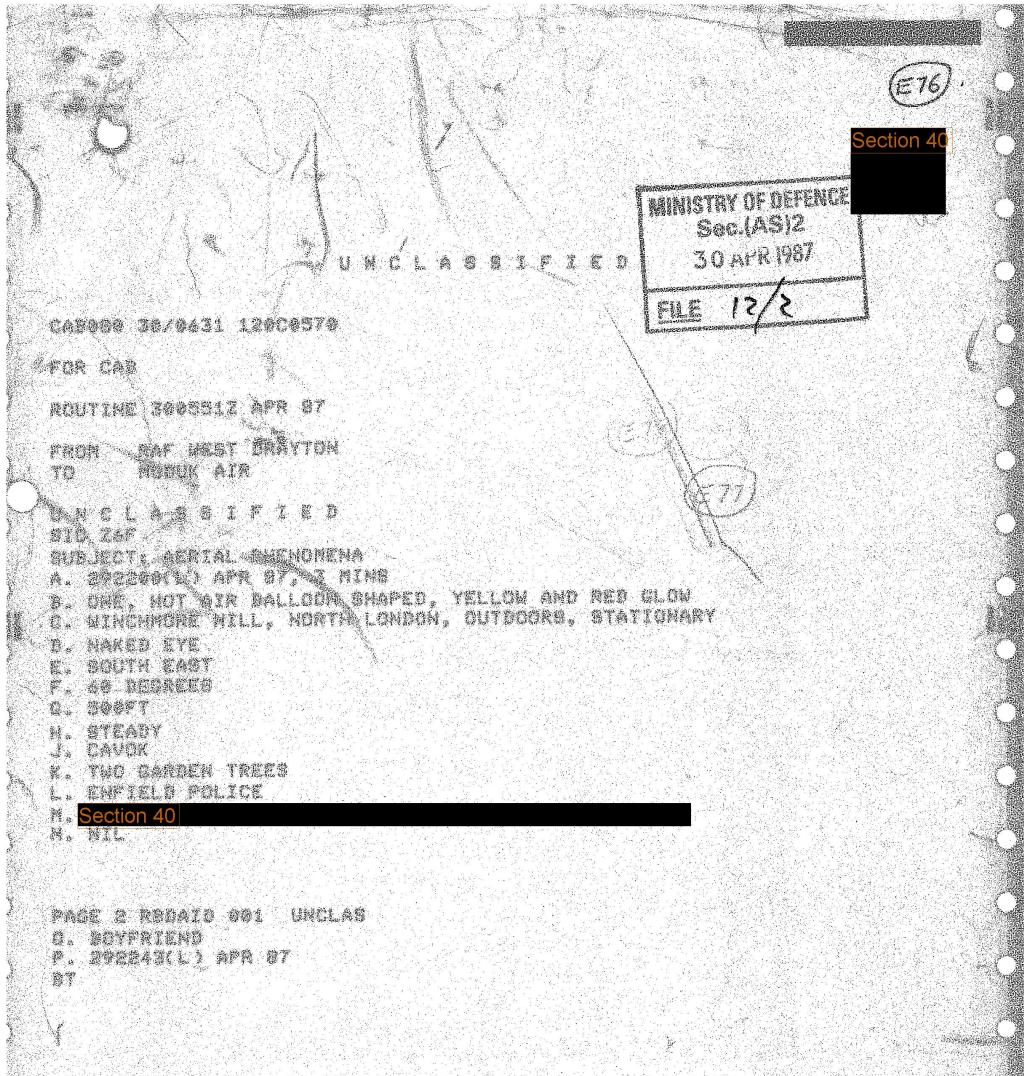
Date & Fine of Receipt of Report. 0215. 15/5/87 MINISTRY. OF DEFENCE Sec. (AS)2 19 MAY 1987 FILE 12/2








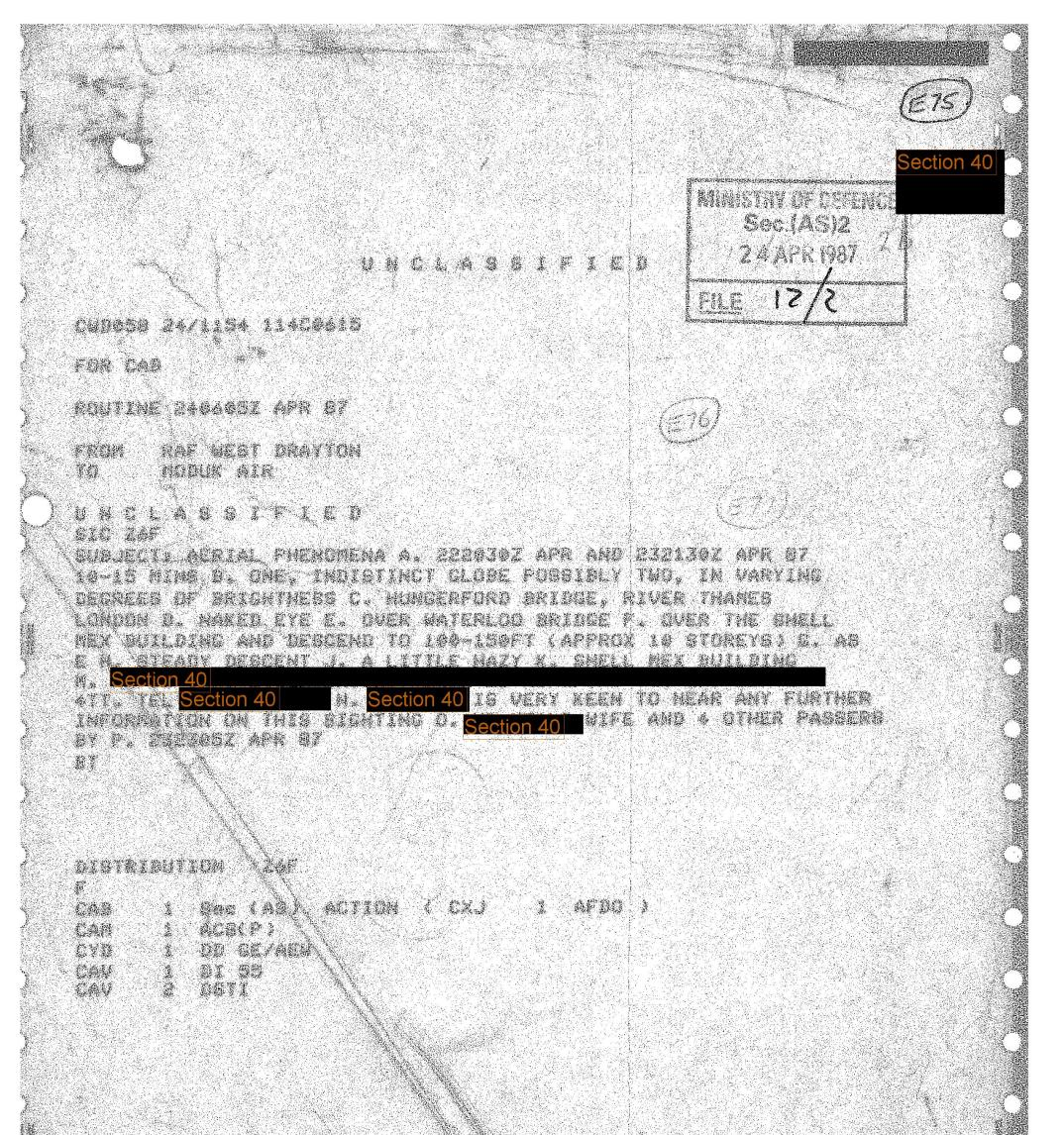




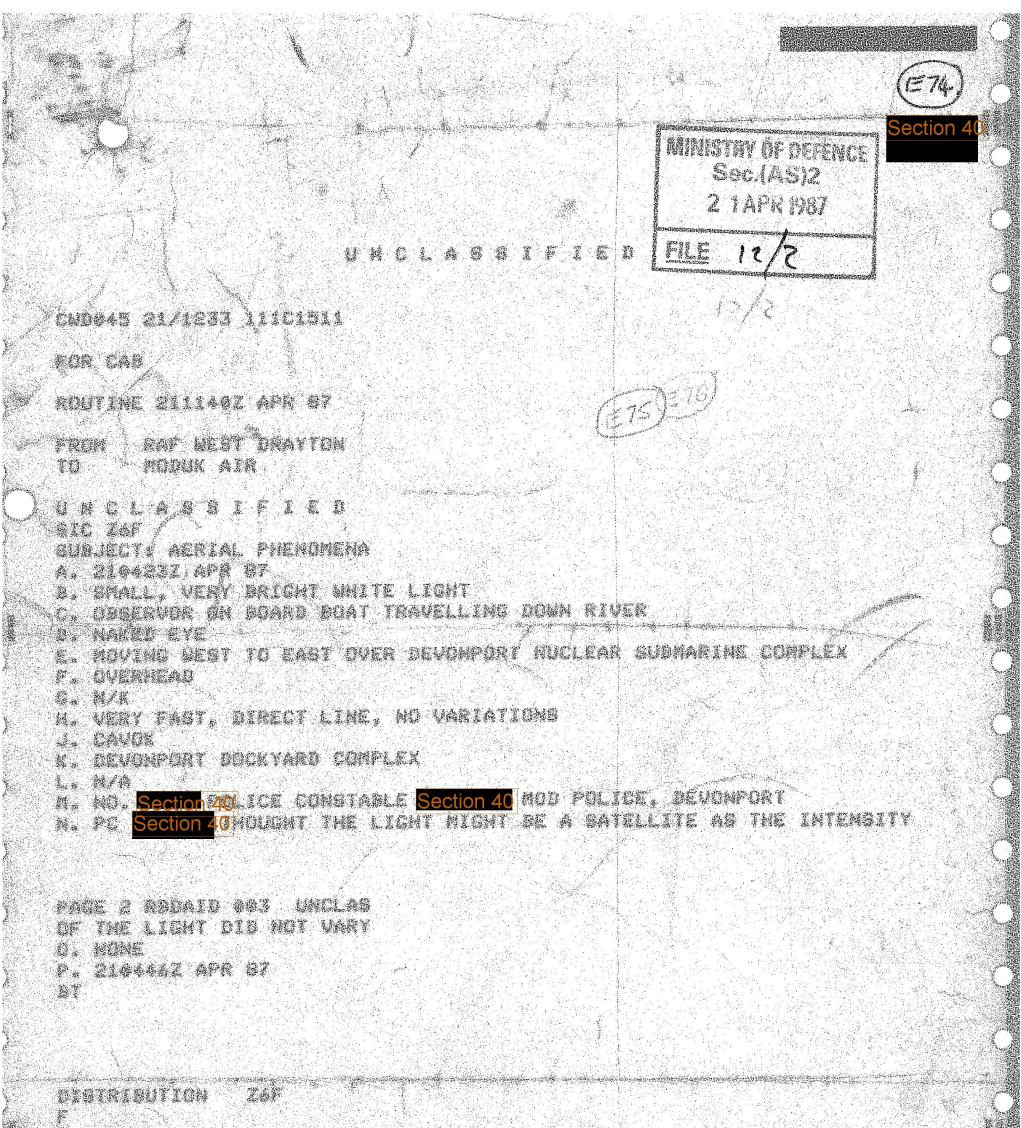
DISTRIBUTION ZOF

100



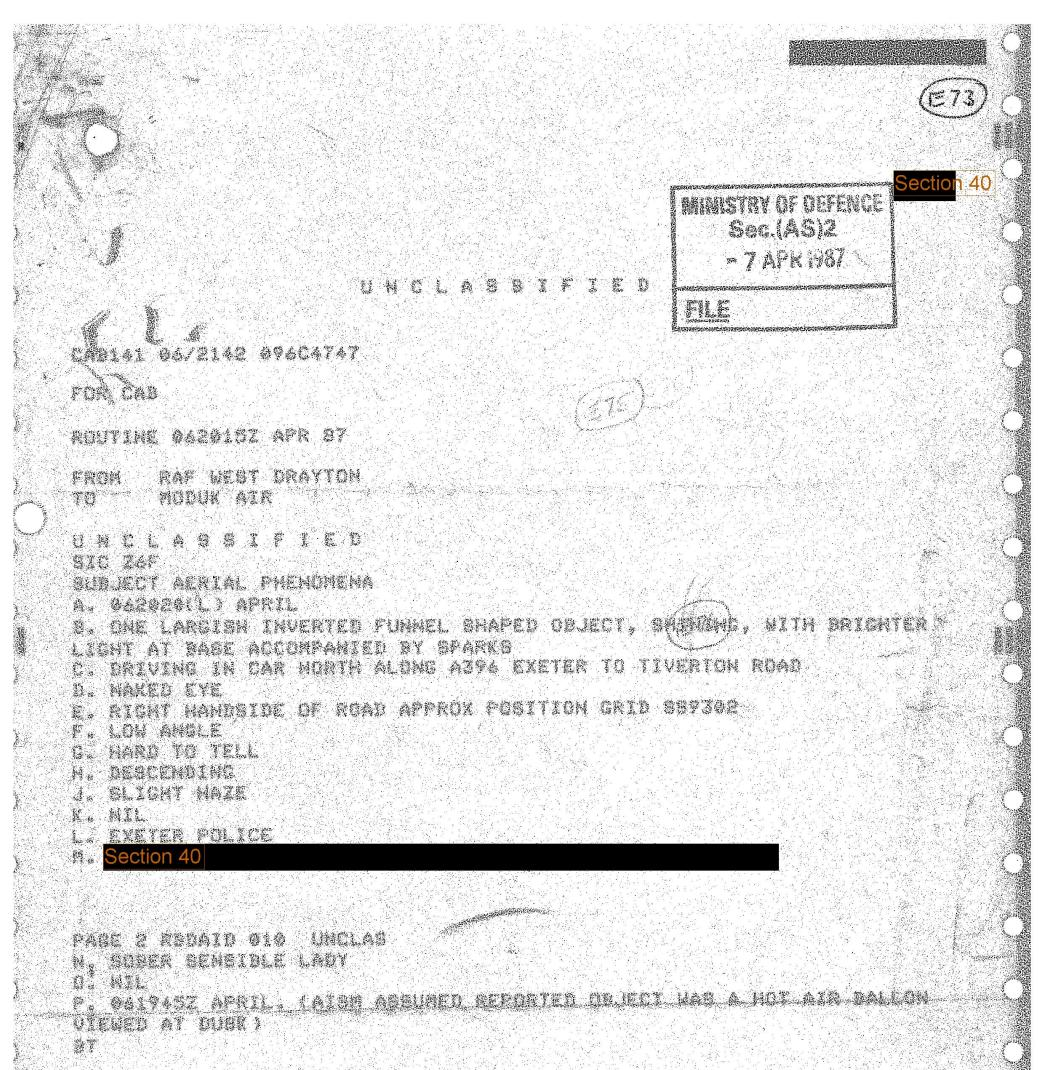







CAN I SPOINS) ACTION (CXJ, I AFDO) CAN I ACS(F)







		MINISTRY OF DEFENCE Sec.(AS)2 Ucr2pac
		ANNEX A TI
REP	ORT OF AN UNIDENTIFIED FLYING O	000 500
A.	Date, Time & Duration of Sighting	6 Apr 87 0925-0930Z
B.	Description of Object (No of objects, size, shape, colour, brightness)	Bright, like flood light large, white far away
C.	Exact Position of Observer Location, indoor/outdoor, stationary/moving	Outside
D.	How Observed (naked eye, binoculars, other optical device, still or movie	Naked eye.
anj 19 ∎ ◆	Direction in which object first seen (A landmark may be more useful than a badly estimated bearing)	South
	Angle of Sight (Estimated heights are unreliable)	High
د د ا د کر	Distance (By reference to a known landmark	1 - 2 miles.
к р	Movements (Changes in E, F & G may be of more use than estimates of course and speed)	Circled then wont No
).	Met Conditions during Observati (Moving clouds, haze, mist etc)	ions Clear sky.)

Nearby Objects (Telephone lines, high voltage lines, reservoir, lake or dam, swamp or marsh, river, high buildings, tall chimneys, steeples, spires, TV or radio masts, airfields, generating plant, factories, pits or other sites with floodlights or night lighting)

Κ.

© Crown Copyright

.~**4**

Nii

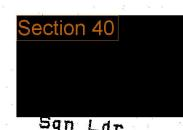
3

£	** 		
, . 			
Ļ	. To whom reported (Police, military, press etc)		
Μ.	Name & Address of Informant	Section 40	
N.	Background of Informant that may be volunteered	Painter & Decorato	
0.	Other Witnesses	Nil	
P.	Date, Time of Receipt		
Q.	Any Unusual Meteorological Conditions	060950Z Apr 87 No.	
R.	Remarks		
Name and a sub-			

7 Apr 87 Date.

Distribution:

Sec (AS)2

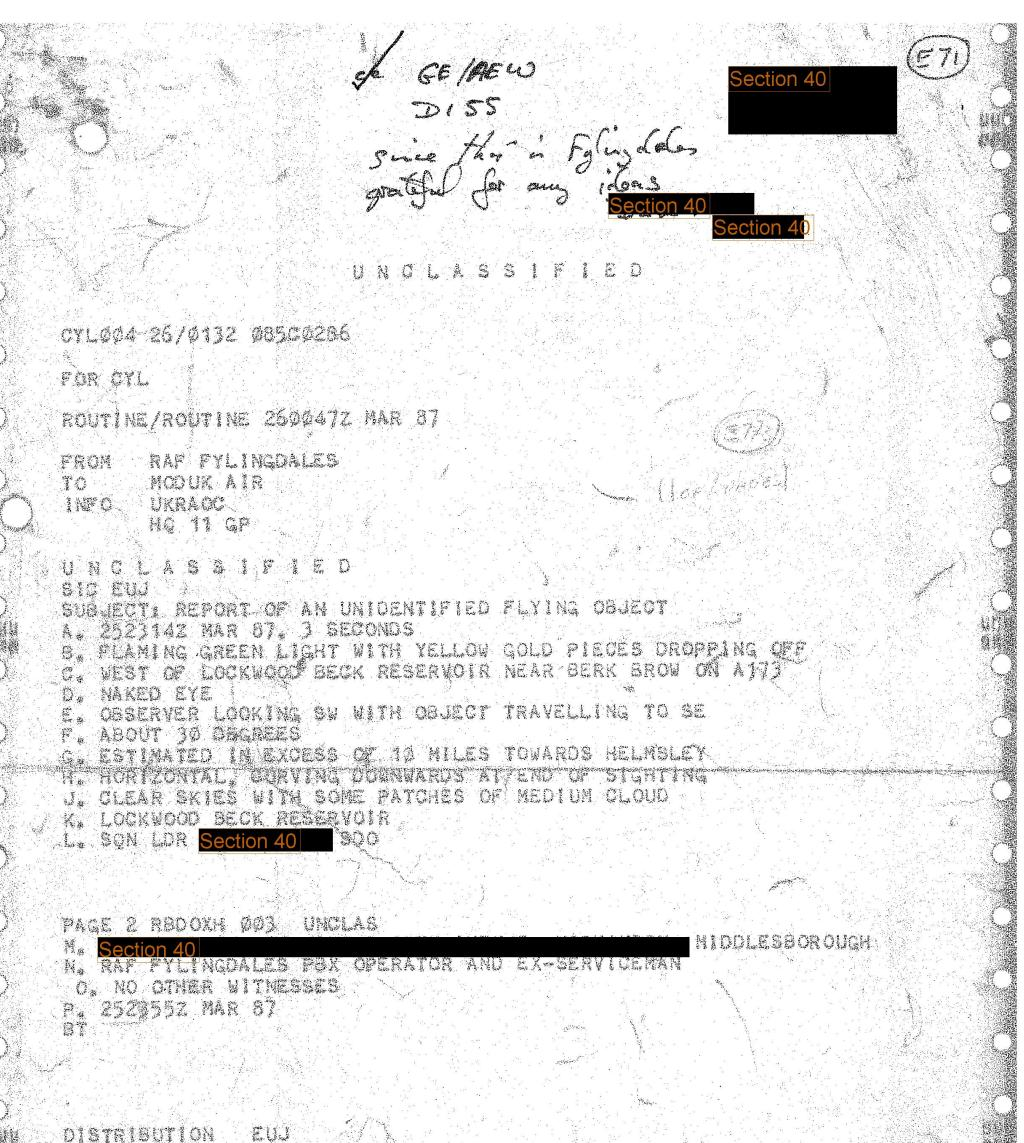


Sqn Ldr Duty Ops Officer AF Ops

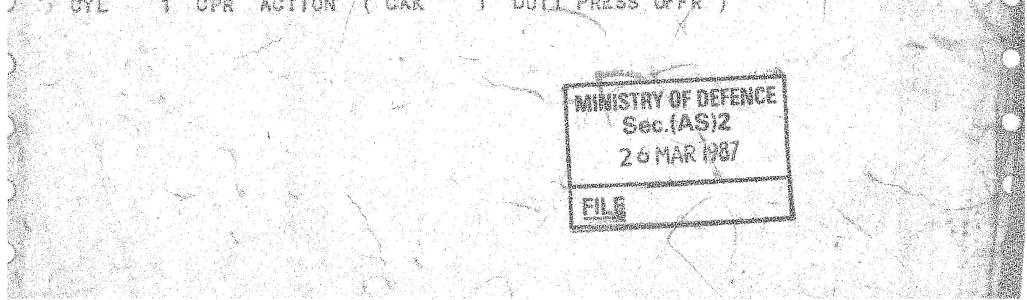
AEW/GE DI 55 File AF Ops/2/5/1

© Crown Copyright

14



A MAR INVIAL / MILL I DUTY COROR ADDA



JEFAEW	EDE
MINISTEY OF DEFENCE	Section 4 <mark>0</mark>
UNCLASSIFIED AIR FORCE OPERATIONS	
CWV029 21/1118 080C1062	
FOR CWV	de la companya de la c
PRIORITY 211000Z MAR 87	
FROM HQP AND SSUK TO AFOR	
U N C L A S S I F I E D SIC 13F/1BJ FOR DUTY OPS OFF. UFO SIGHTING. AT 210300Z MAR 87 SCT Section 40 Section 40 CIVILIAN POLICE HQ, DERBYSHIRE Section 40 REPORTED THE FOLLOWING. SIGHTED AT 210005Z MAR 97 AT CURBER IN DERBYSHIRE, OS MAP SHT 27 MAP REF 260747 TRAVELLING S TO N. SEEN BY Section 40 Section 40 Se	
PAGE 2 RBDAPJ 001 UNCLAS NEGATIVE RESULTS BT	
Sec.(AS)2	
23 MAR 1987	

COPIED TO SIZE (AS) GIE (AIZ	2	(EGA)
5112/A12 DISS	MINISIKY OF DESENCE	Section 40
UNCLASSIFIED	AIR FORCE OPERATIONS	
CXJ011 15/0211 074C0367		
PRIORITY 1501002 MAR 87 FROM UKRAOC TO MODUK AIR		
U N C L A S S I F I E D SIC 13F/IBJ SUBJECT UNIDENTIFIED FLYING OBJECT. MODUK FOR AFD. GE A 150010Z MAR 37 FIVE MINUTES B THREE. MOVING. HELICOPTER SIZE. VARIOUS BRIGHT O C ON ROAD FROM COOKHAM TO MAIDENHEAD D NAKED EYE E FROM MAIDENHEAD TO SLOUGH F 3000 TO 5000 FEET G DIRECTLY ABOVE H MOVING EAST J FULL MOON. CLEAR SKY. NO WIND K NO SIGNIFICANT OBJECTS L CIVILIAN POLICE M Section 40		
PAGE 2 RBDOYI 004 UNCLAS N NIL D NONE P 150040Z MAR 37 BT		
DISTRIBUTION ISF		** ¥

CXJ 1 AFDO ACTION (CXJ 1 AFDD)

DISTRIBUTION IBJ

-

· entre

and they

CYO 1 DD EWER ACTION (CHJ 1 AFOO >

MINISTRY OF DEFENCE Sec. (43)2 16 MAR 1987

<u>[</u>]

٠

1

et DISS GE/AEW

From: FCF

1.

2.



Reference: PSS/214/3/AIR

UNIDENTIFIED FLYING OBJECT PROFORMA

EQ PASS (UK) RAF RUDLOE MANOR HAWTHORN, WILMS, SN13 OPQ Details of Complaint. a, Name: PC Section 40 TEL; Section 40 Address: WAREHAM POLICE STATION bø Sighting: Date/Time of Sighting and Duration: THUR 12 MAR 2105 - 2120 (3 PASSES OVER AREA) a. Position of Observer: CHIDEOCK MANOR, LOOKING NORTH WITH PC Section 40 be How Observed: BINOCULARS - NAKED EYE C. Direction Object first Seen: TRAVELLING WEST TO EAST, 12 - 16% ABOVE HORIZON d. Angle of Elevation: 0. Î. Distance of Object from Observer: IN EXCESS OF 3 MILES Movement of Object:STRAIGHT LINE, UNIFORM SPEED g.

Met Conditions: CLEAR, INTERMITTANT CLOUD, DRY, STARLIT h.

Nearby Objects: COPSE OBLITERATES WEST HORIZON, OBSERVER IN VALLEY je

Section 40 bury ser To thom Reported:SGT N.

Other Mitnesses: PC Section 40 1.

te in colour YELLOWISH 14 11 TOP 4 BE

- Comments: 2 Lines 211 曲 BETWEEN LIGHTS 1 OR 2 OTHER LIGHTS COLOUR NOT DISCRIBABIE OBJECT TRAVELLING 2 x OWN LENGTH EVERY SECOND
- 20 Date and Time Received:

.




PTO

PCSection 40 IS ONE OF THE STAFF AT HRH'S RESIDENCE AT CHIDEOCK, HE IS INTERESTED IN ASTRONOMY, HAS LIVED NEAR RAF UNITS AND IS ABLE TO RECOGNISE AIRCRAFT. HE OBSERVED THE OBJECT FROM 2 OR 3 DIFFERENT POSITIONS, THE SHAPE HE SAW LOOKED LIKE AN F 111, WINGS SWEPT BACK BUT NO DISCRIBABLE ENGINE NOISES, HE VIEWED THE OBJECT THROUGH 7x50 BINOCULARS.

a, age in white

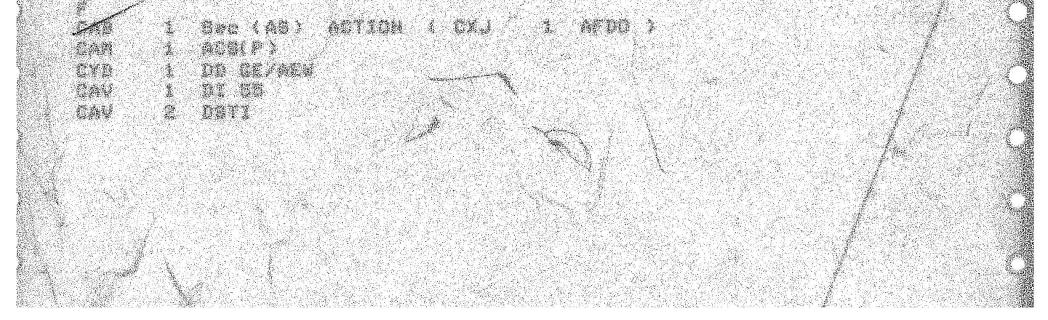
1

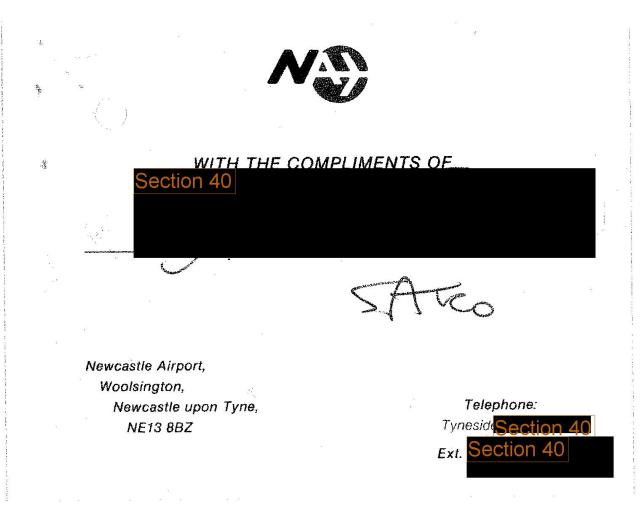
	n daa ya ni			
				(EG7
	a a a a a a a a a a a a a a a a a a a		eren werden seiner ster eine state die seiner ster ster ster ster ster ster ster st	Section
	a a a an a an a		n MINISTRY OF B Sec.(AS 1 1 MAR F	
	i i i i i i i i i i i i i i i i i i i	(ಭಾಷಣೆ ಹೇಳು	ner Sussemmentersensensensensensensensensensensensensens	See State of
CWD063 11/0734 074				NEW CONTRACTOR OF CONTRACTOR
				*
ROUTINE 1107072 M				
FROM RAF WEST DA TO MODUK AIR	26 Y T ()H			(EGE)
UNCLASSIF SIC ZAF			i i i i i i i i i i i i i i i i i i i	
SUBJECT AERIAL PHE A. 110055 FIVE TO	ten minutes	بسو سر و و بسو اس محر مود مود و غرام . کس	e a to be a to be to the to	273 X.6 27 2 3.4
B. ONE OBJECT ROCH A RIM ABOVE IT C. ON THE B4524 (1		N	MIMLY OF LIGHT	a "i a a a a a a a a a a a a a a a a a a
and the second sec			· · ·	
D. NAKED EYE E. West Towards R			а 11 ал	
F. 15 FEET ABOVE G. ACROSS THE ESTI	THE RIVER			
n. Not known J. Fine	a a a			
K. H/A L. HQPEDUTH WALES		tion 40		
L. MURDUUT WALED	1 hit has a tail tail find to the tail tail to the tail tail tail tail tail tail tail tail			
а				
PAGE 2 REDAID 001				Alders and any second and a second a
Section 40				с с В _л в
i, Mihti		: <u>.</u>		n n n n n
P. 1103272 MAR BT				
			5 K.	
	[.]	1		*
DISTRIBUTION ZA	784 94		5 5 5 1	



			EGG).
		MINUSTRY OF DESENCE Soc.(AS)2 - 9 MAR 1987	Section 40
	9 6 11 9 9 9 F 8 6 M	Service Control of the service of th	
148236 06/2251 865C\$947		and an	
tor can ³ u			
WUTINE 0480007 MAR 87	a de la companya de		4
tion raf west draytón Il Modux Air	and the second		
JHCLASSIFIED NCLASSIFIED	ter de la competencia		
NUBJEOT AERIAL PHENOMENA 1. 0410402 MAR 07 TWO MIMUTI 3. OHE PALE BRIGHT ORIEN OR.	CE Ject, glowing on An	o der. nol. sõuno	
A 10462 MAR BY THO MINUT THE PALE BRIGHT GREEN OR SAGE Section 40 THURN	CS JECT, GLOWING ON AN FORTH, IN HIS HOUSE		
Section 40 No. 1010 Section 40 No. 1010 No. 1010	JECT, GLOWING ON AN	loortus mit es	
ALL PALL BRIGHT ON MINUTI DATE ALL BRIGHT ONLEN OF Section 40 NOT ANOUN NOT ANOUN	JECT, GLOWING ON AM FORTH, IN HID HOUSE	loortus mit es	
ALL PALL PALL OF TWO MUNUTI ONE PALL PALL PALL OF CALEN OF Section 40 NOT KNOWN NOT KNOWN NOT KNOWN NOT KNOWN NOT KNOWN NOT KNOWN	JECT, GLOWING ON AN FORTH, IN RIØ HOUSE I DIRAPPEARED	LOOKING OUT (EE)	
Section 40 Section 40 NATE AND NATE AND NOT ANOMA NOT ANOMA NOT ANOMA NOT ANOMA NOT ANOMA NOT ANOMA NOT ANOMA NOT ANOMA NOT ANOMA NOT ANOTAL	JECT, GLOWING ON AN FORTH, IN RIØ HOUSE I DIRAPPEARED	LOOKING OUT (EE)	
Section 40 Section 40 NOT KNOWN NOT KNOWN NOT KNOWN NOT KNOWN NOT KNOWN NOT KNOWN	JECT, GLOWING ON AN FORTH, IN RIØ HOUSE I DIRAPPEARED	LOOKING OUT (EE)	

12.6F





.

© Crown Copyright

.

(loFZPAGES)

NEWCASTLE AIRPORT

Report on Unidentified Flying Object

- A. Date, Time (local) Duration of Sighting.
- B. Description of Object.

Number, size, shape, colour, brightness, sound, smell etc.

- C. Exact Position of Observer. Geographical Location, indoors/outdoors, moving/stationary
- D. How Observed.

Naked eye, binoculars etc, still/movie camera

- E. Direction in which Object First Seen. Landmark may be more use.
- F. Angular Elevation of Object. Estimated heights are unreliable.
- G. Distance of Object from Observer.By reference to a known landmark wherever possible.
- H. Movements of Object.

Change in E, F and G may be of more use than estimates of course and speed.

- J. Meteorological Conditions During Observations. Moving clouds, haze, mist etc.
- K. Nearby Objects.

Telephone or high-voltage lines; reservoir, lake or dam; swamp or marsh; river; high buildings, tall chimneys, steeples, spires, TV or radio masts; airfields; generating plant; factories; pits or other sites with floodlights or other lighting.

L. To Whom Reported.

Police, military organisations, the press, etc.

- M. Name and Address of Informant.
- N. Any Background Information on the Informant that may be Volunteered.

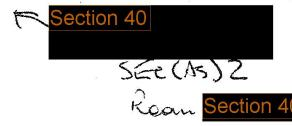
	WIST I	av of		
		ac.(A	5)2	
	Mary B	en v	22.0	
	distriction (1)	i Mar	1987	
	E 40			
cae/307%(101874)	haiding Xiyang (unistanisty national sector of the sector of	a managa sa	TALLACATION DATE
and the state	and the second s			
4 9 15	ST PERTY			

0. Other Witnesses.

P. Date and Time of Receipt of Report.

The details are to be telephoned immediately to AIS (Military) LATCC W/D Section EAG. The completed report is to be sent by the originating air traffic service unit to the Ministry of Defence (AFOR) R.A.F.

Main Building Whitehall SW1



NEWCASTLE AIRPORT

Report on Unidentified Flying Object

Α.	6th March 1840 5mins.					
в.	Pale Green Sphere					
C.	Longbenton - Outdoors					
D.	Naked Eye					
Е.	Not Reported					
F.	55					
G.	Not Reported					
Н.	RAIN - SNOW 1850 Metar 16015 2500m 68 RASN 7 ST005.					
J.	ΝΟΝΕ					
Κ.	POLICE					
L.	Section 40					
Μ.	South Gosforth, Newcastle upon Tyne.					
N.						
0.						

welle sparse and second NEWCASTLE AIRPORT -9 Mar 1987 AIR TRAFFIC

© Crown Copyright

6/3/87.1858.....

Ρ.

•

With The Compliments of O i/c AF Ops G, Room Sect on 40 Ministry of Defence Main Building Whitehall London SW1A 2HB Section 40 25

UNIDENTIFIED FLYING C	BJECT (E64)
MANUAL OF ATR TRAFFIC SERV	ICE Part 1 Section 40
20.12.76 Amendment	12.
Date, Time Duration of Sighting.	
6TH MARCH 1840 FR	EN MINS
Description of Object	an a
PALE BRIGHT GREE	N GLOWING
Exact Position of Observer. OUTSIDE HIS HOUSE.	
How Observed.	
Direction in which Object was first seen.	
UNKNOWN	
Angular Elevation of Object	
	• •
Distance of Object from Observer.	
UNKNOWN	
Novements of Object.	₩₩₩₩₩₩₩₩₩₩₩₩₩₩₩₩₩₩₩₩₩₩₩₩₩₩₩₩₩₩₩₩₩₩₩₩₩
SLOW MOVING THEN LARGE FO	SHAND DISAPPEARED.
Heteorological Conditions During Observations. Moving Clouds, Haze, mist etc.	
CLEAR SKY -	· · ·
Nearby Objects.	
HOUSING ÉSTATE	
To Whom Reported.	
NORTHUM BERLAND	POLICE
Name & Address of Informant.	
ection 40	S. GOSTORTA NEWASTLE

Any Background Information on the informant that may be Volunteered.

Other Witnesses.

NONE

Date & Time of Receipt of Report.

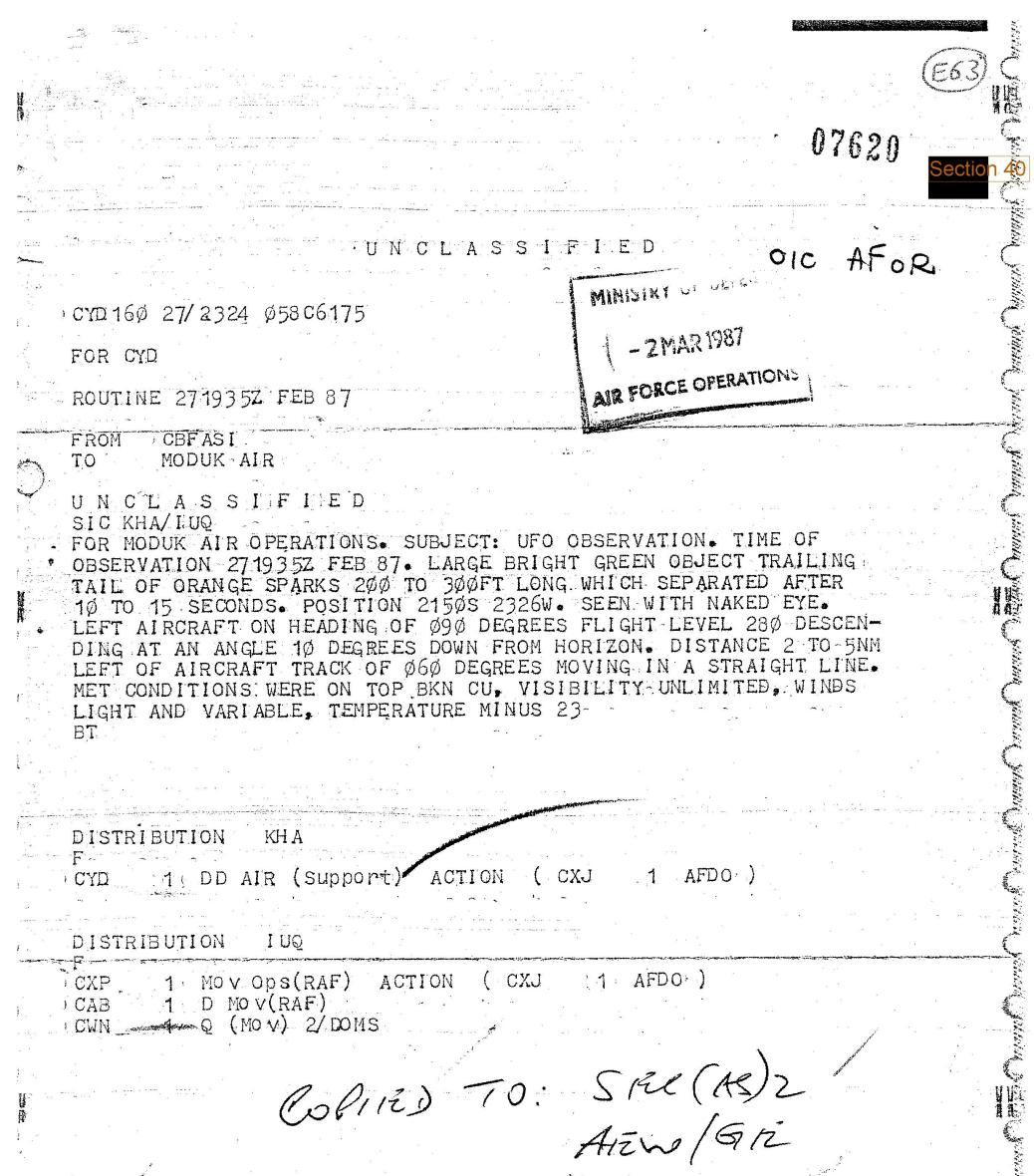
1915. 6THMARCH 87

e e Rigina i


MINISTRY OF DEFENCE C. Parta ·16 MAR 1987

© Crown Copyright

.



		MIC	TRY	and the second	ncr	Cac
	4.其他	8 K K 2 Q Q F	* * * * *	花 点学 王	S.F. S.	
No. Ante Ballon		No.	n Vefe	. A		
	· · · ·	illin illin		AR		Ť
2.0.1	877 4 89	Analyzaniani	anterrando de	alinessent.		a station and the



© Crown Copyright

•

0550/24/02/87

FREE TEXT ENTRY

CMA5091I PAGE 1 **OF** 1

HQ OPERATIONS

MESSAGE FROM GOOLE SUB

SIGHTING OF UFO *****

ABOUT 0140HRS ON TUESDAY 24TH FEBRUARY 1987. Section 40

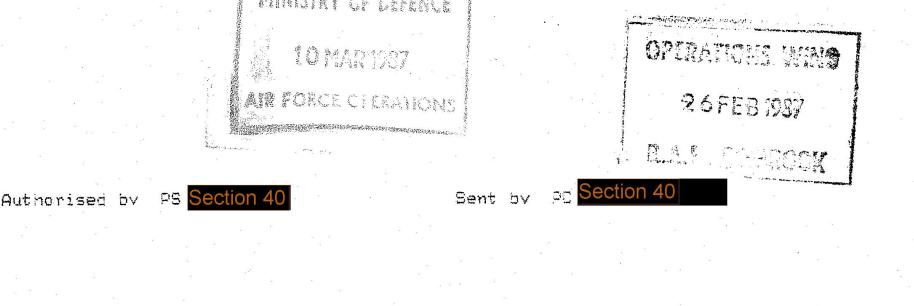
WAS DRIVING HIS TAXI ALONG THE A18 EAST Section 40 BOUND TOWARDS SCUNTHORPE. WITH AT THE TIME WAS A 16 YEAR OLD NEIGHBOUR Section 40 AND THREE FRIENDS FROM SCUNTHORPE. ASV THE VEHICLE APPROACHED PILFREY BRIDGE Section 40 BECAME AWARE OF A STATIONARY OBJECT IN THE SKY TO HIS RIGHT. THE OBJECT RESEMBLED AN AIR BALLOON IN THE SHAPE OF A SAUSAGE, AND HAD THREE SEPARATE FLASHING RED LIGHTS IN A HORIZONTAL LINE. THERE WAS A CONSTANT GREEN LIGHT TO THE LEFT OF THE RED LIGHTS AND WHAT APPEARED TO BE A CLUSTER OF BRIGHT WHITE LIGHTS ON THE UNDERSIDE OF THE OBJECT BENEATH THE RED LIGHTS. Section 40 CONTINUED TO SCUNTHORPE WERE HE LEFT HIS THREE FRIENDS AND. RETURNED TO CROWLE VIA THE SAME ROUTE, WITH AS HIS ONLY Section 40 PASSENGER. AS HE APPROACHED THE SAME LOCATION , PILFREY BRIDGE, HE SAW THE OBJECT IN THE SAME POSITION. Section 40 CONTINUED FOR ABOUT ONE MILE AND PULLED INTO THE LAYBY JUST BEFORE CROWLE CROSSROADS. WHERE THE TWO OF THEM GOT OUT OF THE CAR TO VIEW THE OBJECT. AT THIS TIME THE OBJECT

WAS JUST ABOVE TREE LEVEL AND SLOWLY RISING AND THE ONLY NOISE THAT COULD BE HEARD WAS A LOW HUMMING SOUND. THE TWO OF THEM GOT BACK INTO THE VEHICLE AND AS THEY PULLED OFF THE OBJECT QUICKLY FLEW PAST THEM TOWARDS CROWLE BRICKYARD. A DISTANCE OF ABOUT A MILE AND HALF WHICH WAS COVERED IN A COUPLE OF SECONDS.

FROM THAT POSITION Section 40 COULD SEE THEAT THE OBJECT WAS ROUGHLY THE SAME SIZE AS A SINGLE DECKER BUS. AND SAW IT CIRCLE ROUND TOWARDS STUBLEYS FARM ON THE SOUTH SIDE OF THE A18 AND INTO THE WOODS. Section 40 WENT HOME AND THEN RETURNED TO THE CANAL BRIDGE ON THE A161 NEAR TO CROWLE CROSSROADS WITH HIS BINOCULARS. FROM THERE HE SAW THE OBJECT TRAVEL TOWARDS SANDTOFT AND DISSAPEAR FROM VIEW.

STATES THAT HE SAW THE OBJECT ABOUT ONE MONTH AGO NEAR THE Section 40 A18 AT TUDMARSH CORNER, ABOUT 1930HRS, WHEN THE OBJECT APPEARED TO FOLLOW HIM FOR A SHORT DISTANCE BEFORE DISAPPEARING.

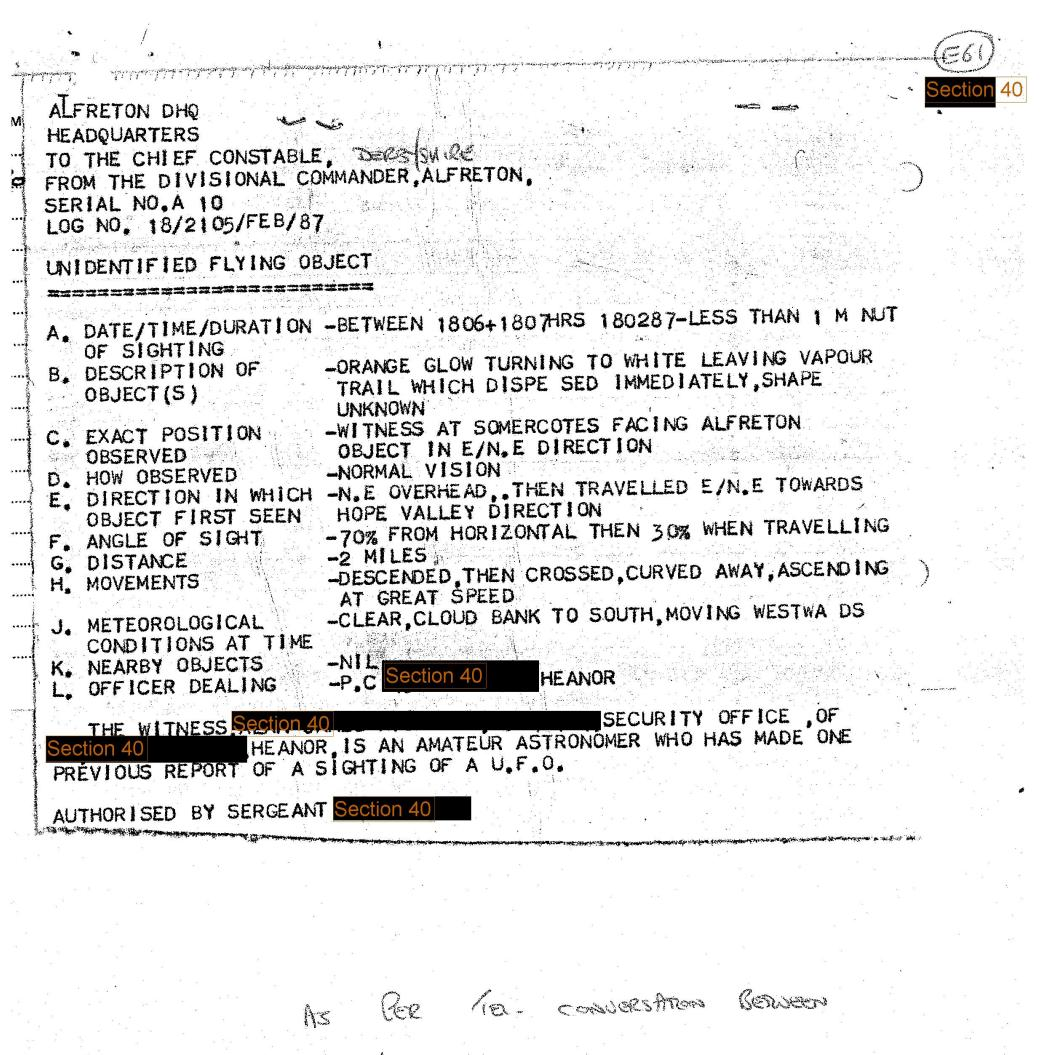
MINISTRY OF DEFENCE






With the Chief Constable's Compliments

Constabulary Headquarters, Butterley Hall, RIPLEY, Derby. DE5 3RS



F 19+02.8

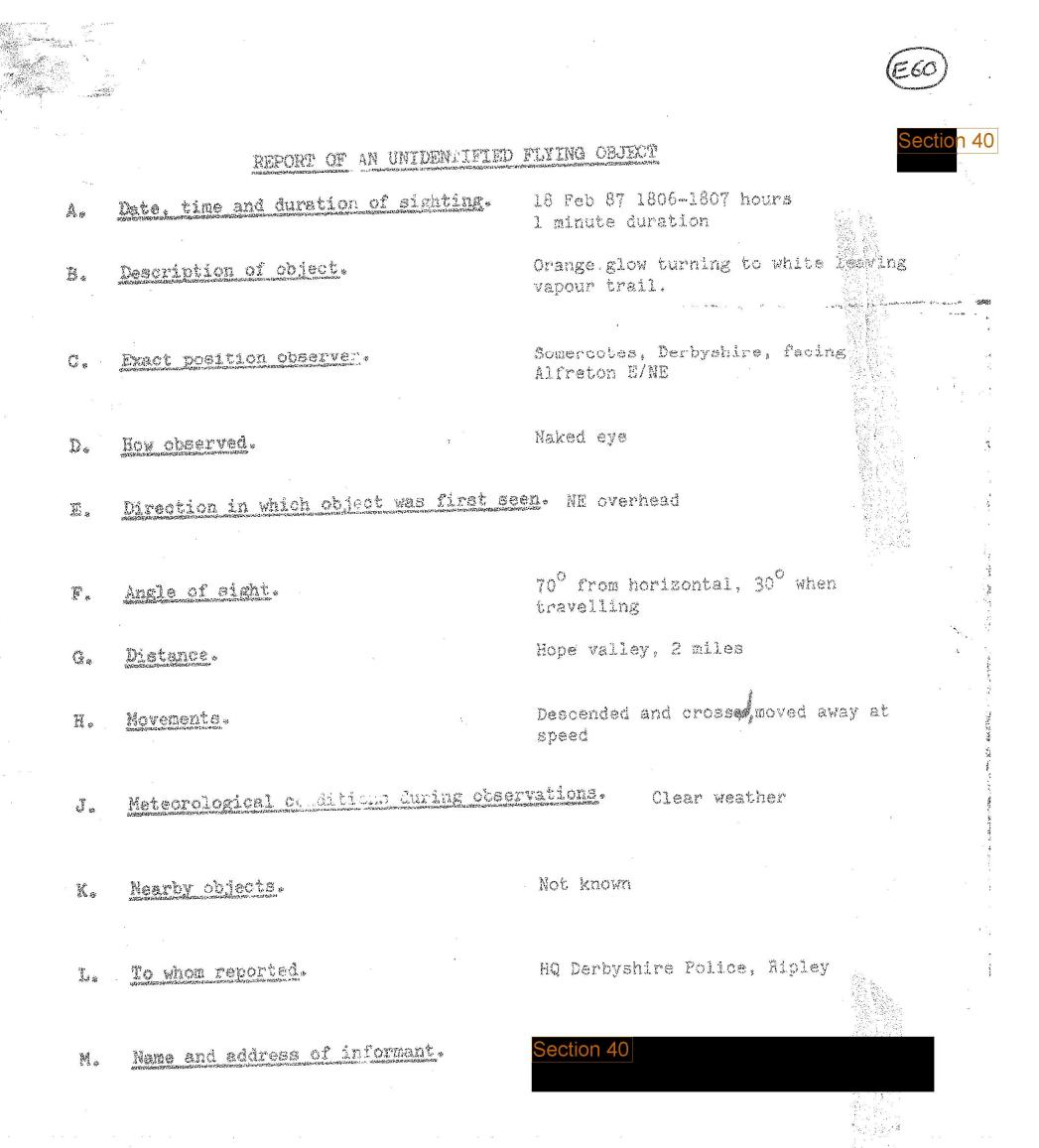
ection 40

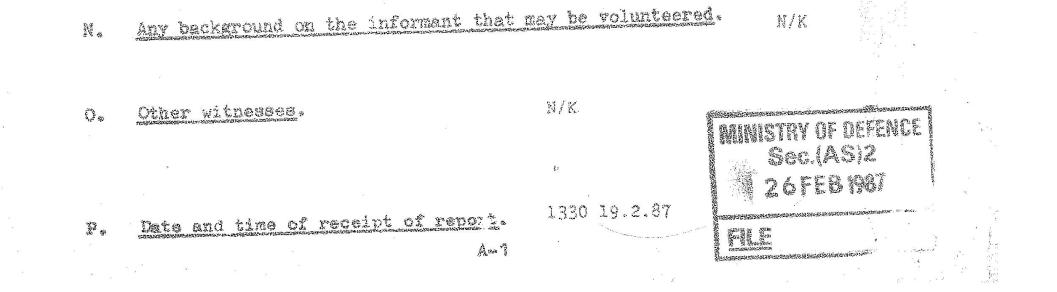


en J

Yar

Section 40

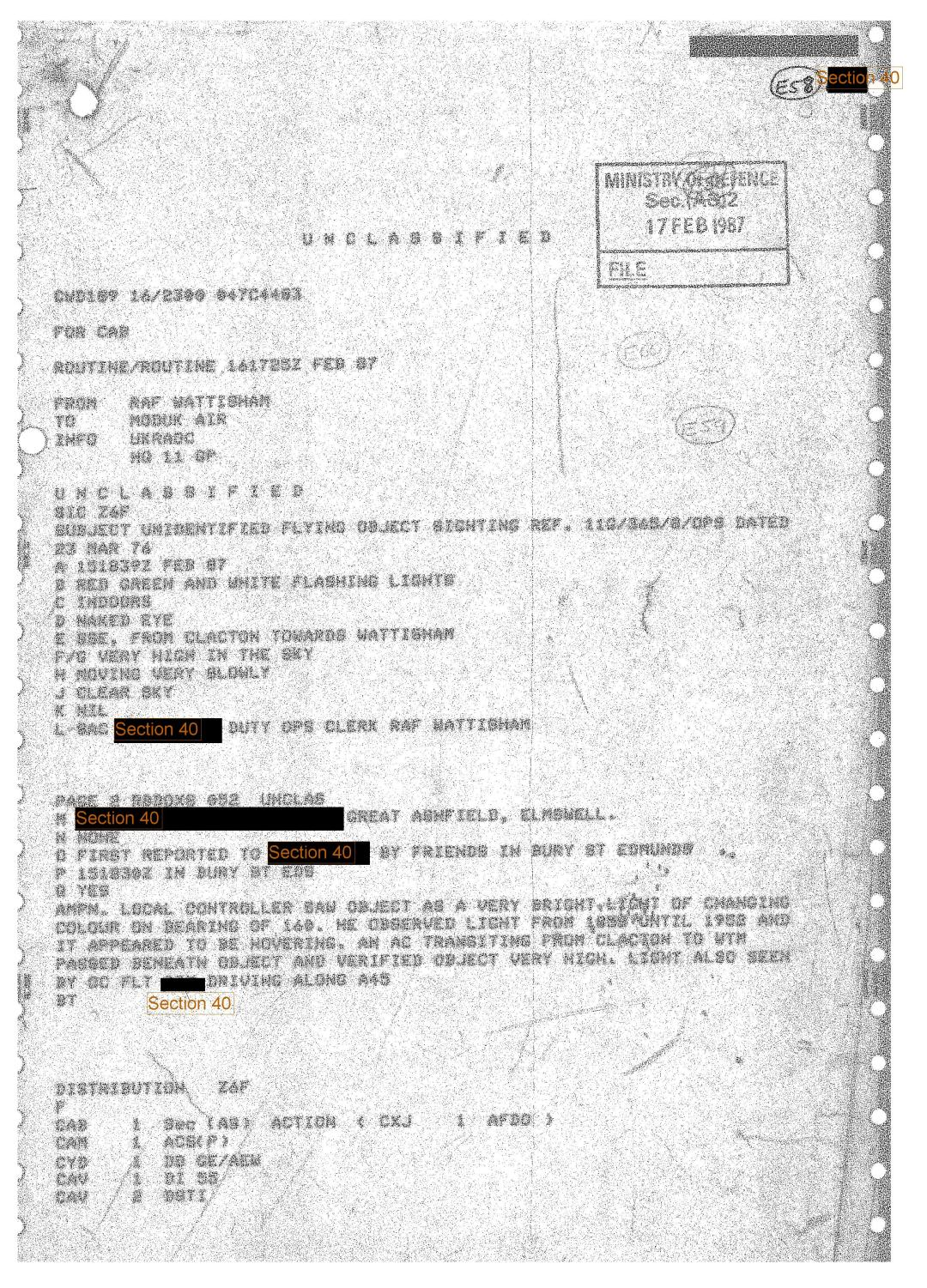


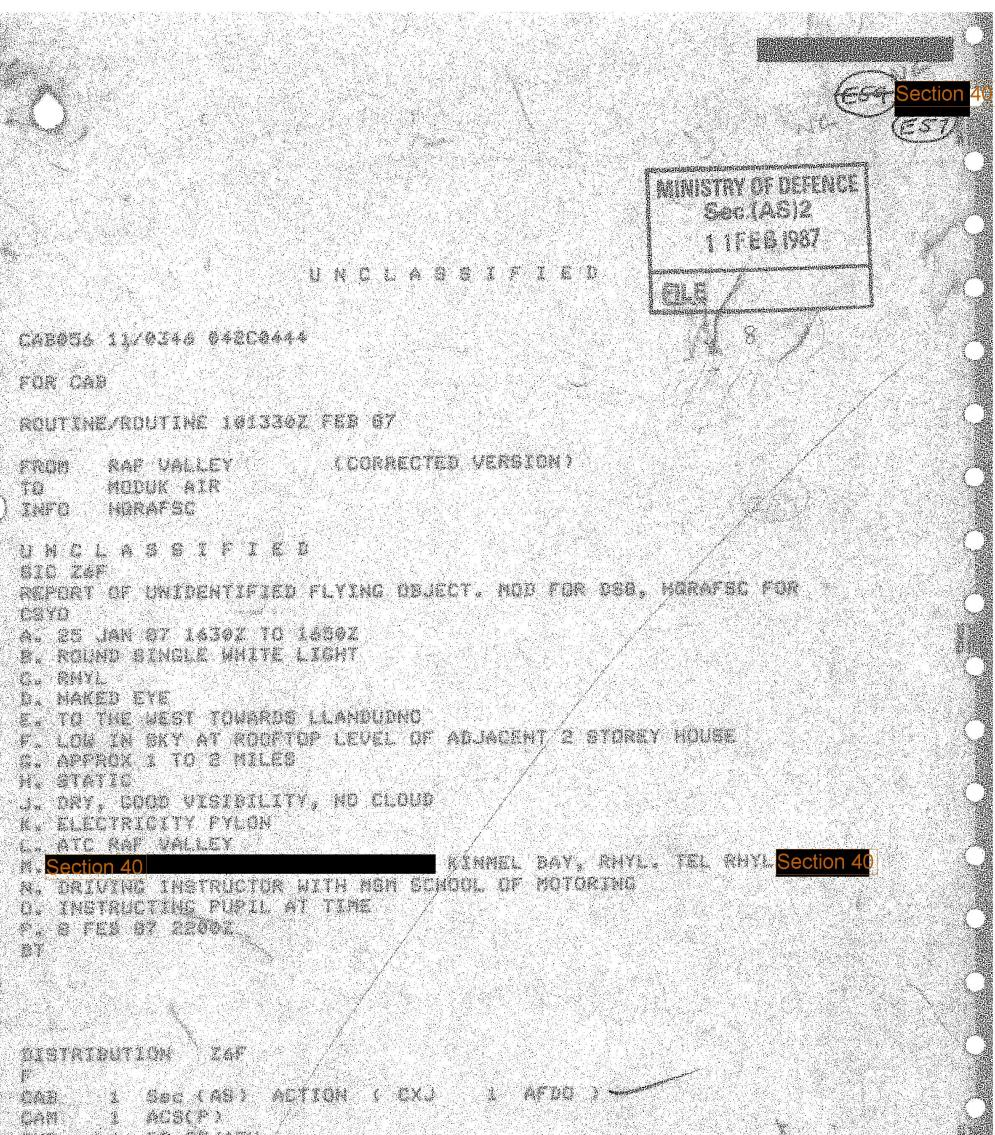


	Section 4 <mark>0</mark>
	UNIDENTIFIED FLYING OBJECT PROPORMA
⁸ е ⁸ в	
m:	Reference:
Deta	ails of Complaint.
a.	Name: Section 40
Ъ.	Address: Section 40
κ. 3	("fardow;
	and the first of and the second of and the second of a second o
Sig	hting:
2.	Date/Time of Sighting and Duration: 1513067-6057 1000
Ъ,	Position of Observer: Same Reacters,
	ESSIA AS FEDERAL
<u>.</u>	How Observed: A second second
	ADJEVEUS (SSC SSC SSC SOLUTION SUBJECT)
đ,	Direction Object first Seen: 2027 - NO2NNEAST,
	Angle of Elevation: A correction marked of F instant to algul
(enc.	
Ĩ\$	Distance of Object from Observer: 2 ~~~~~~
	Novement of Object: measured and a superior
ça ~	Ascerted bey dollary.
120	Net Conditions: clear, class hand says, many
	E the second of
linde.	Nearby Objects:
44	and the second sec
K.A.	To Whom Reported: Service Force
4 4 4	Other Witnesses:
	Det a. b. Sig a. b. c. d. c. c. d. c. c. d. c. c. c. c. c. c. c. c. c. c. c. c. c.

m. Comments: Aeuros sightings. These was a dange grow brand to white received a separ trail 3. Date and Time Received: that which made under the







CYD I DD GE/AEW

